

SkillLet's Look at Maps

A Community in Canada

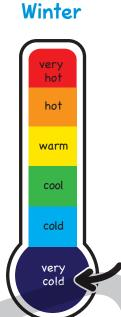
Natural Features of Canada Legend ARCTIC OCEAN lowland wetland mountain river community border PACIFIC OCEAN ATLANTIC OCEAN Tyendinaga 1 cm = 340 km

Tyendinaga is a community in Canada. Canada has many natural features, such as wetlands and lowlands. Wetlands are wet, swampy lands. Lowlands are flatlands that are lower than the land around them.

nss2_gc_c01_sampler.indd 1 4/20/16 1:10 PM

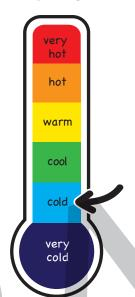
Seasons in Tyendinaga

Tyendinaga has four seasons.



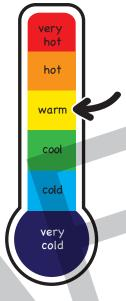
In winter, it snows.

Spring



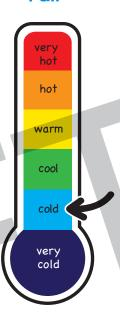
In spring, it is warmer than winter. It might still snow.

Summer



In summer, most days are sunny.

Fall



In fall, it often rains.

Let's Talk

- What natural features do you see on the map?
- What natural features are near Tyendinaga?
- What connections can you make to Tyendinaga?

Let's Do

- 1. Choose one season.
- 2. Draw a picture of what people in Tyendinaga might wear outside during that season. Show the people doing an activity, such as ice-skating or swimming.

Chapter 3

Copyright © 2016 by Nelson Education Ltd. 9780176792626